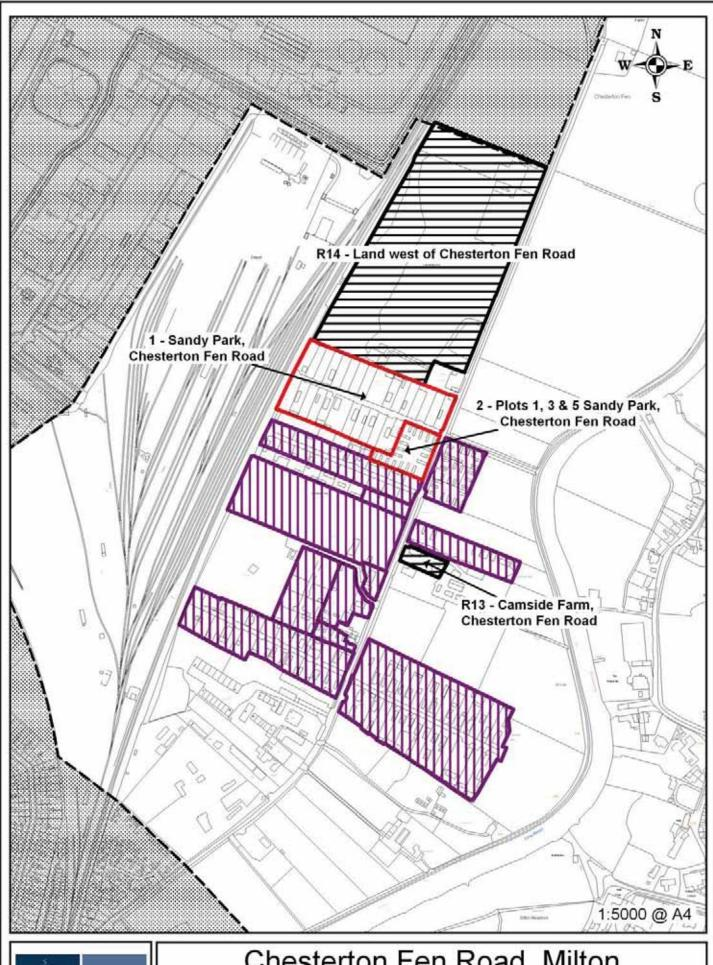
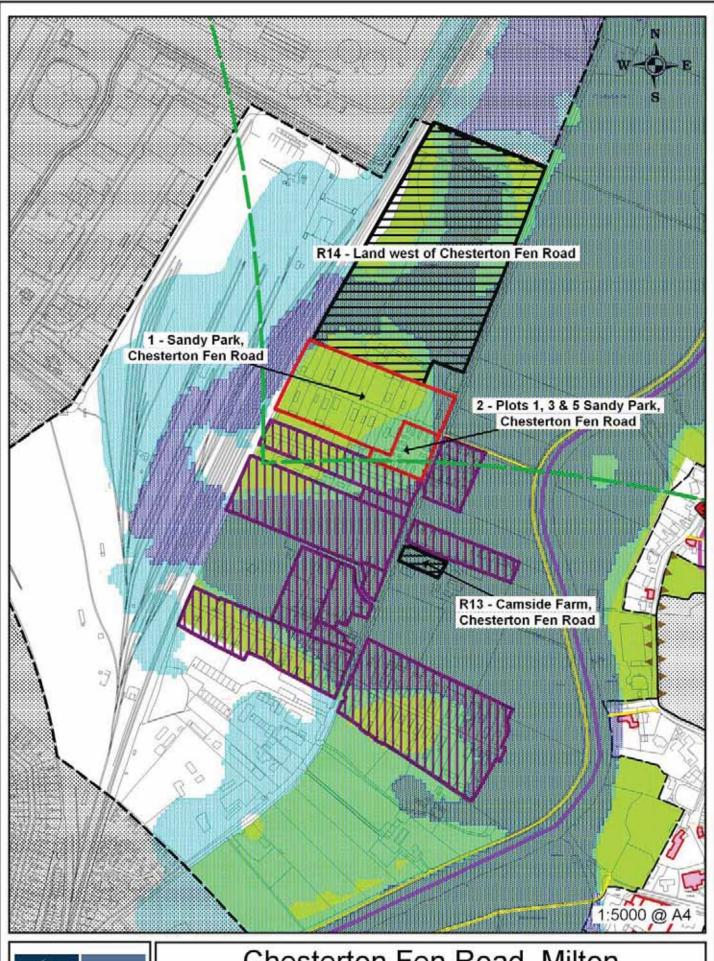
D. LOCATION AND CONSTRAINTS MAPS FOR SITE OPTIONS AND REJECTED SITES BY VILLAGE

Gypsy & Traveller Site Option	▲ Food Shop
Major Development Site - Site Option	General Practitioners
Rejected Site Option	Green Belt (Policies ST/1 & GB/1)
Authorised Gypsy & Traveller Site	Historic Parks & Gardens (Policy CH/1)
Authorised Travelling Showpeople Site	▲ ▲ Important Countryside Frontage (Policy SE11)
1000m buffer of Development Framework	Listed Building
1000m buffer of Cambridge City	Local Nature Reserve (Policy NE/7)
2000m buffer of Food Shop, General Practitioner and Primary School	Major Developed Site in the Green Belt (Policy GB/4)
2000m buffer of Food Shop, General Practitioner and Primary School within Cambridge City	Outdoor Sports Area
Air Quality Management Area	Post Office
Area outside of District	Primary School
Mark Bus Stop	Protected Village Amenity Area (Policy SE10)
Childrens Playspace	Right of Way
Conservation Area (Policy CH/5)	Scheduled Monument (Policy CH/2)
County Wildlife Site (Policy NE/7)	Secondary School
Development Frameworks (Policy DP/7)	Site of Special Scientific Interest (Policy NE/7)
Environment Agency Flood Zone 2 - Medium Risk (Policy NE/11)	Tree Preservation Order
Environment Agency Flood Zone 3 - High Risk (Policy NE/11)	





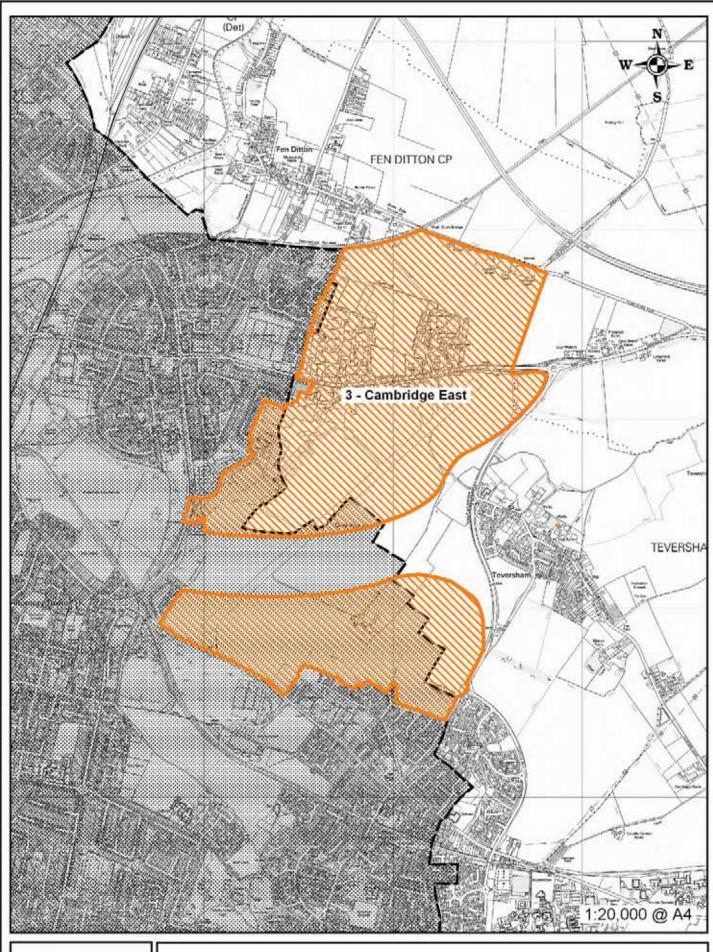
Chesterton Fen Road, Milton Location Map





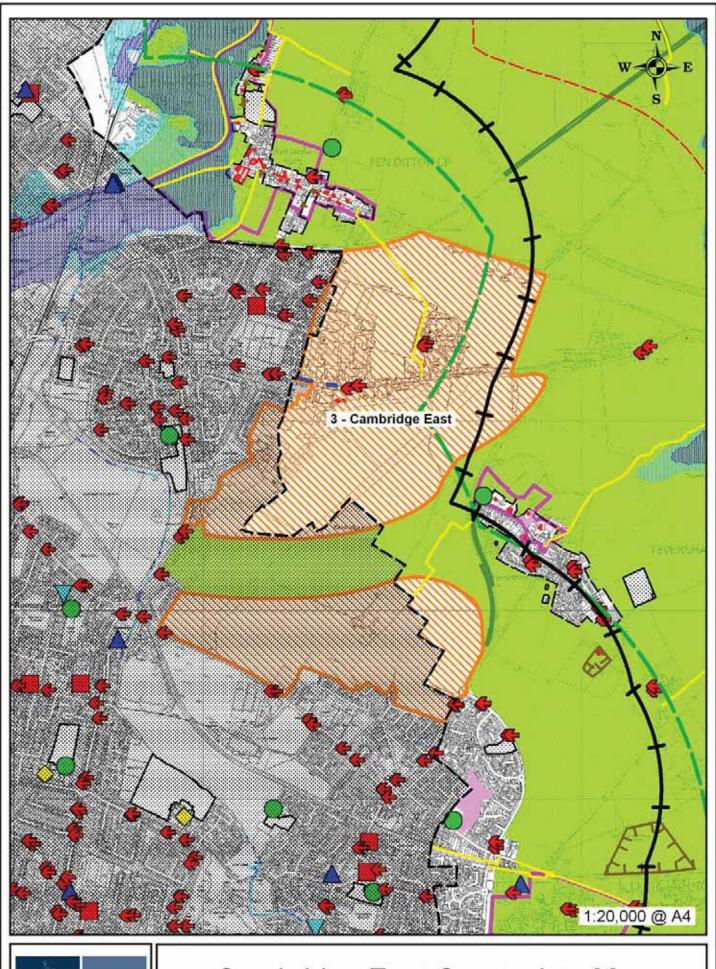
Chesterton Fen Road, Milton Constraints Map

Reproduced from the Orderscore Burney Magaing with the permission of the Corbother of the Magastry Stationary Office & Copyright Unauthorized reproduction infringes. Cross Copyright and may lead to prosecution or Copyright





Cambridge East Location Map





Cambridge East Constraints Map